This file was downloaded from the American Curriculum website





Earth the of lines imaginary Main about Worksheet الملف

<u>Almanahj Website</u> \rightarrow <u>American curriculum</u> \rightarrow <u>6th Grade</u> \rightarrow <u>Geology</u> \rightarrow <u>Term 1</u> \rightarrow <u>The file</u>

More files for 6th Grade, Subject Geology, Term 1		
Worksheet about Features on Earth's surface	1	
Worksheet about Earths Moving Surface	2	
Worksheet about Earth	3	
Worksheet about Earth Day History	4	
Worksheet about Radiation on Earth	5	
Worksheet about Convection on Earth	6	
Worksheet about The Layers of the Earth	7	

Our planet



The Earth is a sphere that goes round the sun. It is called the blue planet. Most of its surface is water.

We can represent the Earth like a...

globe

or a

map





1. Choose:

A map is

ROUND

FLAT

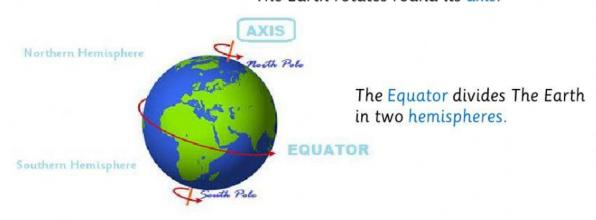
A gobe is

ROUND

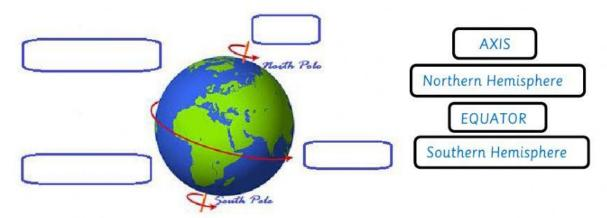
FLAT

2. Look and read

The Earth rotates round its axis.



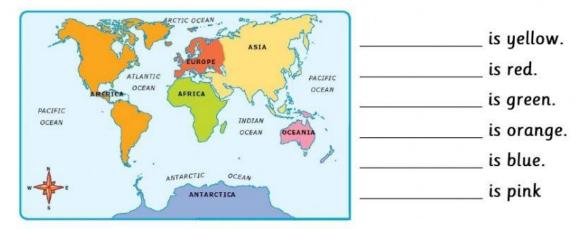
3. Label.



2. Look and write.

There are six continents.

In this map...



3. True or false?

There are five continents.	TRUE	FALSE
There are six oceans.	TRUE	FALSE
The Earth rotates round its axis.	TRUE	FALSE
Spain is in Asia.	TRUE	FALSE
The Equator divides the Earth in three hemispheres.	TRUE	FALSE